

Policies Map changes

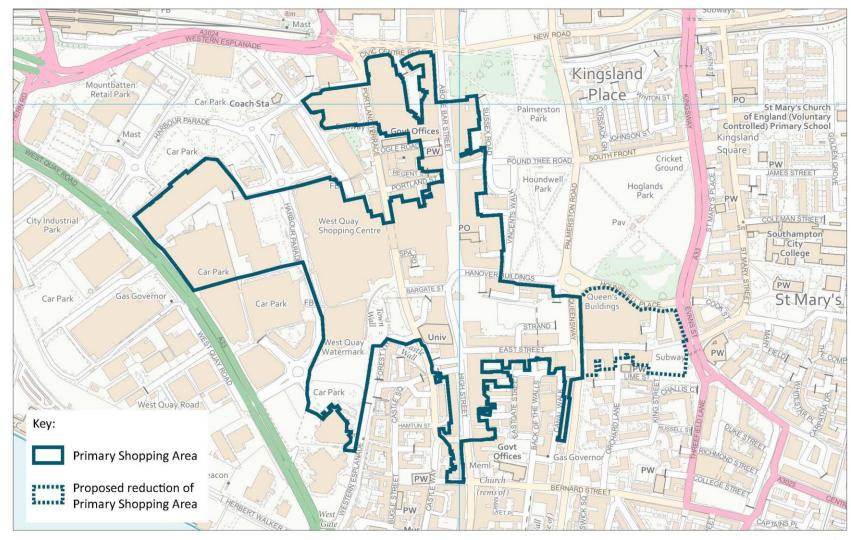
The current Policies Map illustrates the policies in the adopted Southampton Local Plan Review (2006). The City Vision Local Plan will update the policies in the Local Plan Review. These include policies that allocate sites for new homes and employment uses and identify locations and areas where other policies will apply.

The draft City Vision Local Plan is published for consultation in October 2022. Some of its proposals in this plan will lead to changes in the current Policies Map. This booklet contains maps that illustrate these potential changes.

Maps:

- 1. Reduction of the Primary Shopping Area
- 2. Extension to Portswood District Centre:
 - i. Proposed extension to the south of the current centre
 - ii. Possible extension to the north and south of the current centre
- 3. New Local Centres:
 - i. Aldermoor Road, Aldermoor
 - ii. Butts Road, Sholing
 - iii. Copperfield Road, Bassett
 - iv. Exford Avenue, Harefield (new location) map to be added in
 - v. Hinkler Road, Thornhill (added in the Core Strategy 2010)
 - vi. Kendal Avenue (added in the Core Strategy 2010) map to be added in
 - vii. Windermere Avenue, Millbrook
- 4. Extension to local centres:
 - i. Bevois Valley
 - ii. Bitterne Park Triangle
 - iii. Burgess Road
 - iv. St Marys Road
- 5. Night time uses
- 6. Flood Defence Search Zone
- 7. Transport Corridors and Stations
- 8. Housing sites
- 9. Employment sites

Map 1

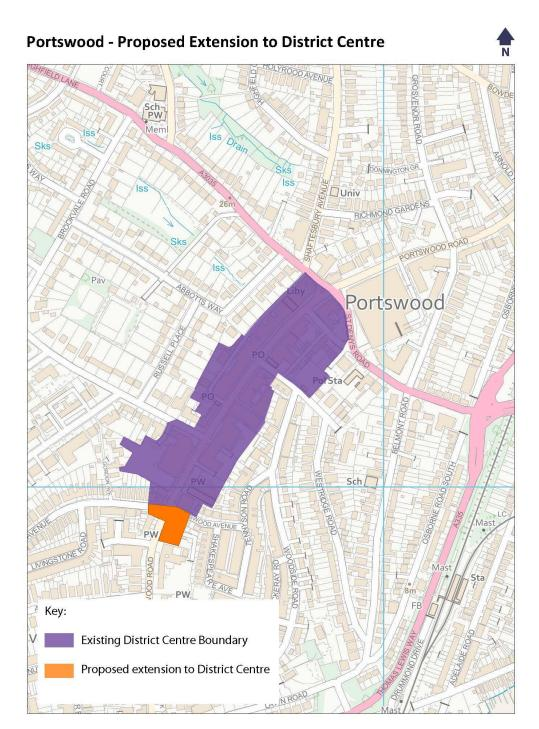


Primary Shopping Zone

This map is reproduced from Ordnance Survey material with the permission of Ordnance Survey on behalf of the Controller of Her Majesty's Stationary Office O Crown Copyright. Unauthorised reproduction Infringes Crown Copyright and may lead to prosecution or civil proceedings. Southampton City Council 100019679 2022



Map 2i



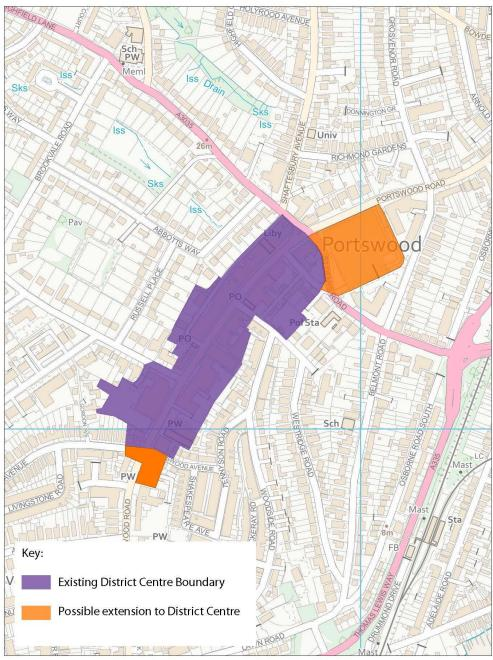




Map 2ii

Portswood - Possible Extension to District Centre





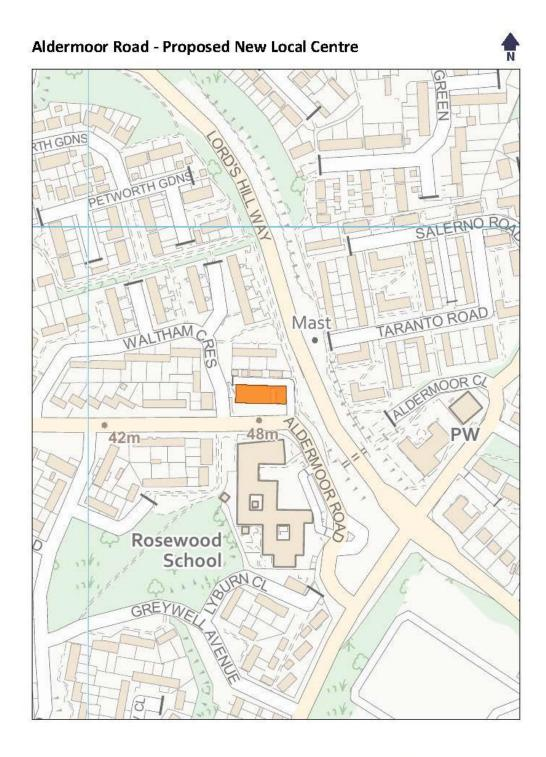
Office © Crown Copyright. Unauthorised reproduction infringes Crown Copyright and may lead to prosecution or civil proceedings.

Southempton City Council 100019679 2022

Scale: 1:5000 | Date: Sept 2022

SOUTHAMPTON CITY COUNCIL

Map 3i

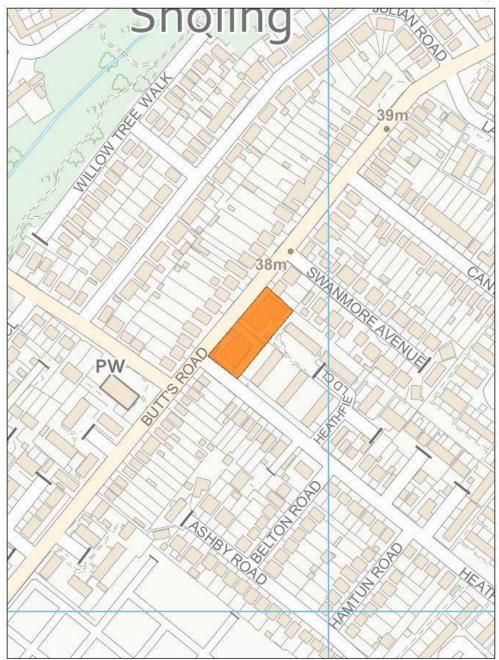






Butts Road - Proposed New Local Centre





This map is reproduced from Ordnance Survey material with the permission of Ordnan as Surveyon behalf of the Controller of Her Majesty). Stationary

1884 & Order Capping's Limited and reproduction intifficual Desire Capping word may lead as presenting as did personaling.



Map 3iii

Copperfield Road - Proposed New Local Centre





This map is reproduced from Ordenius Survey material with the parmission of Ordenius Surveyon behalf of the Costo-Servic Her Big day's Stationary 2004 to Court Country light Commission than reproduction in latingue Court



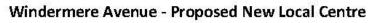
Map 3v



(Nb. Local Centre added in the Core Strategy 2010, not shown on the Local Plan Policies Map)

Kendal Avenue – New Local Centre (added in the Core Strategy 2010, not shown on the Local Plan Policies Map) - map to be added

Map 3vii







The map reproduced from Unbranes in may material with the permanent Ordinana bursayin behalf of the Controller of the Big why? Statemany Effect & Orann Copyright. Unanafhold reproduction intiffigue Drawn Copyright and my lead to prescribe to did percentlings. Southern principles and 1000 19679 2022



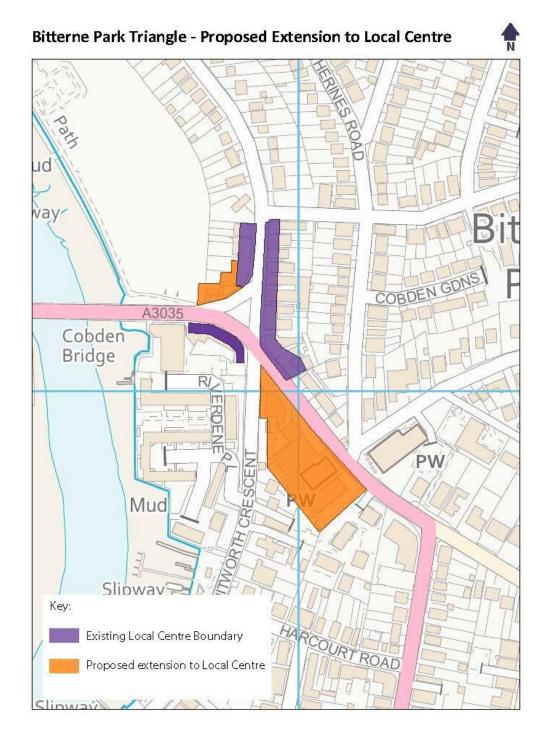
Map 4i







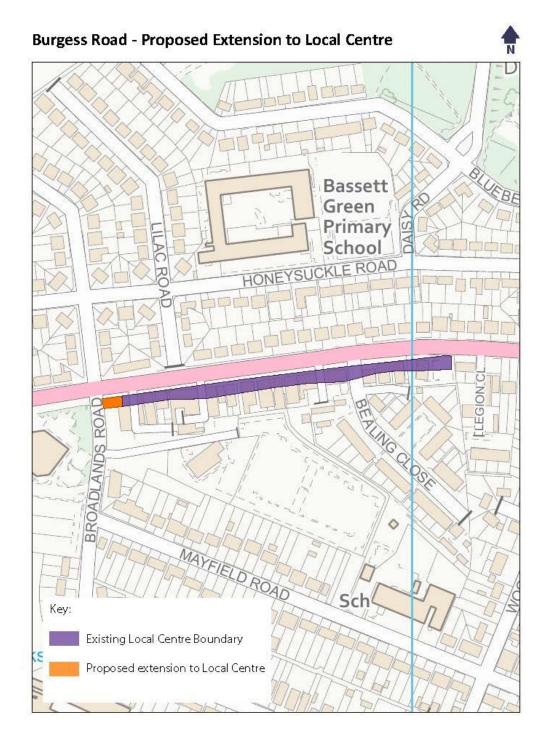
Map 4ii



This map is reproduced from Orbanica Screy material bits by permission of Orbanica Screy on behalf of the Contribut of the Highey's Stationary State of Contributing the Lamberhood in permission behalfing a Court Deprings well may lead to present the orbanic and permission of the Contribution Contribution of 10001979 2022.



Map 4iii



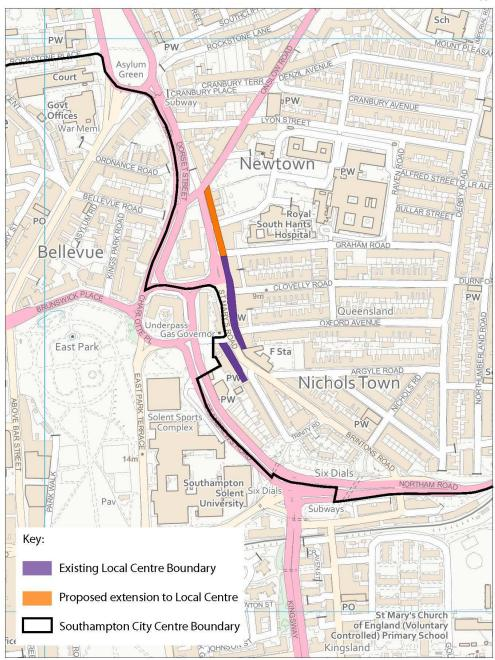




Map 4iv

St Mary's Road - Proposed Extension to Local Centre





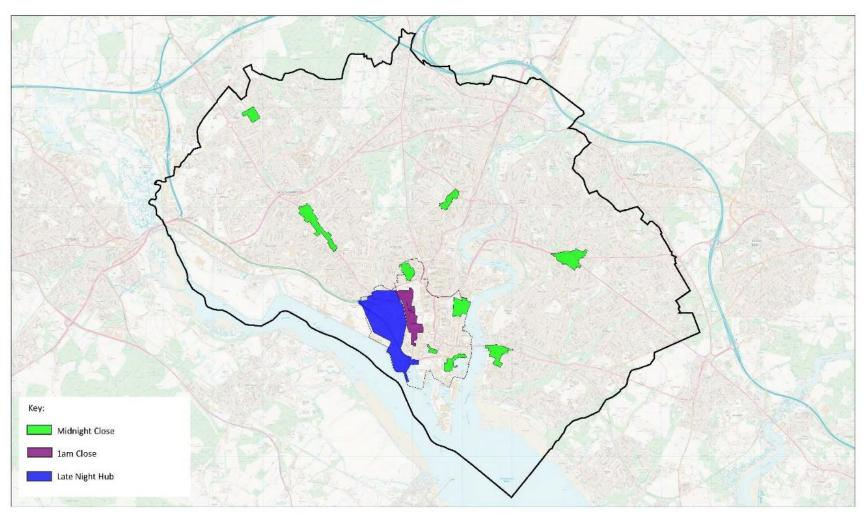
This maps reproduced from Urdinance Survey material with the permission of Urdinance Survey on behalf of the Controller of Her Majesty's Stationary Office O Crown Copyright. Tunamhorised reproduction Infringes Crown Copyright and may lead to prosecution or chil proceedings.

Southempton City Council 100019679 2022.



Map 5

Night time uses



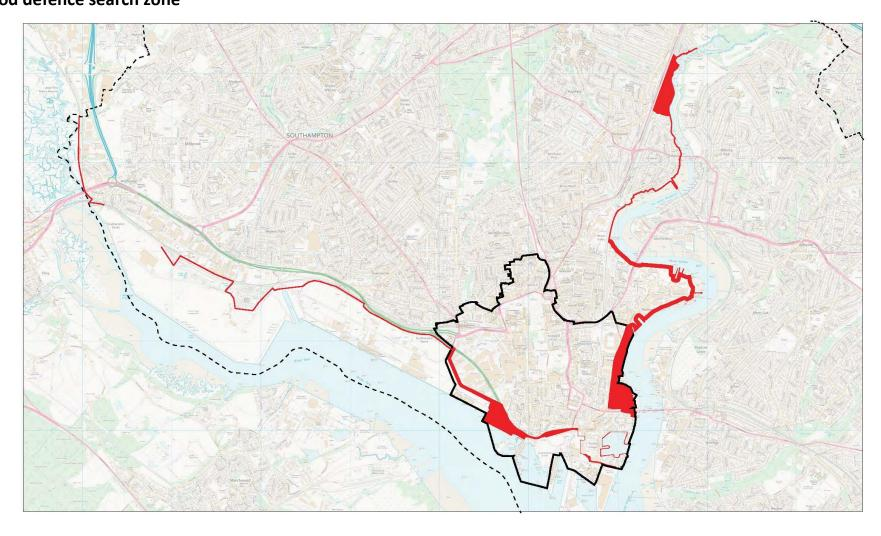
Night Time Economy

The name expert continues to the proceed both the procedure of a recommendation of the commendation of the form the office in procedure of the commendation in the commendation of the procedure of the procedure of the procedure.

20th of Commendation of the procedure of the commendation in the procedure of the procedure of the procedure.



Map 6
Flood defence search zone

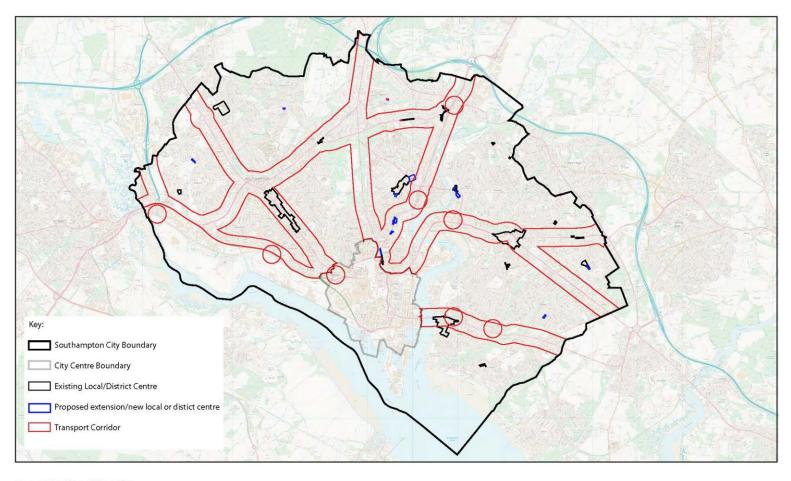


Flood Defence Search Zone

This map is reproduced from Ordnance Survey materia lwith the permission of Ordnance Survey on behalf of the Connoler of Her Majersy's Stationary Office O Cower Copyright. Unauthorised reproduction infringes Crown Copyright and may lead to prosecution or dvill proceedings. Southarproton Cyt, Journal (1001)155/275, Useful (1001)155/275.



Map 7
Transport Corridors



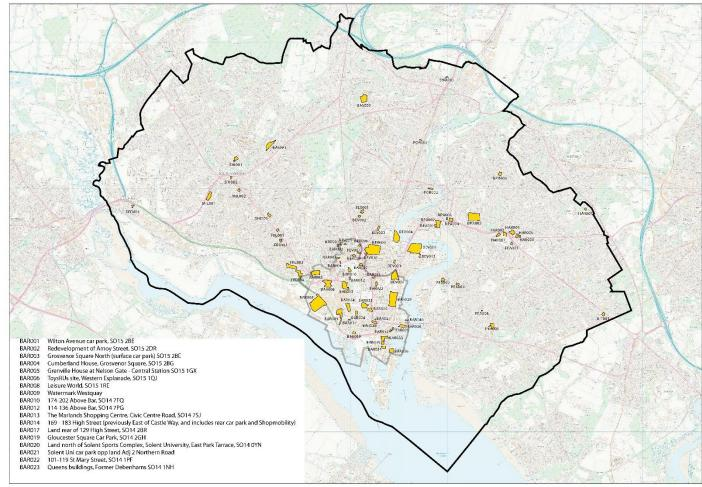
Transport Corridor - 400m buffer

This map is reproduced from 0 rdm nos Survey material with the permission of 0 rdm nos Survey on behalf of the Controller of Her Majority's Station Office & Grown Capyright. Unavalanted reproduction in frages Grown Capyright and may bend to present Alon or child prescredings. Southernston Only Grown LC 1000 (99) 2002.

Scale: NTS | Date: Sept 2022



Map 8



Housing Sites

Note: These housing sites are in draft and will be reviewed as part of the Strategic Land Availability Assessment (SLAA) and in light of change that takes place over the next year as the Council progresses the Local Plan to pre-submission plan stage. Car park sites are also subject to update of the Council's Car Park Strategy.

This may be reproduced from Catherine Survey material with the premiserour of Outherine Survey on pethol of the Canaditar of the Majesty's Sectionery Once O Crown Copyright, Unknown dependencies in integers Crown Copyright and may lead to prosecution or divil proceedings. South transfer Copyright Outhering Copyright Copyright and may lead to prosecution or divil proceedings.



BAR024 Eastgate Street MSCP, SO14 3HB BAR025 East Street Shopping Centre, SO14 1BS BAR027 14-18 College Street BAR028 College Street, SO14 3EJ BAR029 Central Trading Estate, Marine Parade, 5014 5FB RAROSO Floating Bridge Road and Crosshouse Road BAR031 133-141 Albert Road South and 34-35 Canute Road 24-32 Canute Road and 157-159 Albert Road BAR033 Former multiplex cinema site and car parks adjacent to Enterprise House, 4 Ocean Way, SO14 3TJ Car Park adjacent to Tagus House (aka Barclays House) north of Maritime Walk, OceanVillage BAR035 Meridians Cross, 7 Oceans Way, Ocean Village, SO14 3TJ BAR036 Tasman Court, Ocean Village, SO14 3TP BAR046 Crosshouse Road Northbrook Industrial Estate BAS001 Reservoir Site Glen Eyre Road RASO03 BEV001 57-63 Cedar Road (prev Lodge Road, Cambridge Road) BEV002 115-119 Lodge Road, SO14 6QT 30-68 Bevois Valley Road, SO16 OJR BEV003 BEV004 Mount Pleasant Industrial Park Handford Place, SO15 2ED BEV005 Ordnance Road Car Park BEV007 11-31 Bellevue Road, SO15 2AX BEV008 Kings Park Road, SO15 2AY BEV009 Royal South Hants Hospital, Brintons Terrace, SO14 0YG BEV010 99-104 St Marys Road, SO14 0AL BEV011 Drivers Wharf, SO14 0PF BEV012 Bond Street Car Park, SO14 5QN BEV013 Radcliff Court BEV014 Gasholder site, Britannia Road, SO14 5RH 478 Bursledon Road BPA001 Sewage Works, Bitterne Manor, SO18 1AG BPA002 North of Quayside Road Bitterne Warehouse, 126 MacNaghten Road, BPA003 SO18 1GH Bullar Road, 151-165 Bitterne Road West BPA005 St. Marys College, 57 Midenbury Lane, Southampton, SO18 4DJ BPA006 Land adj 29 and 36 Portview Road 263-271 Shirley Road (on corner of FRE001 Malmesbury Road and adj to Freemantle Church) SO15 3HS FRE002 Shirley Business Park Corner site-park road and 53-75 Millbrook FREQ03 Road east Mountbatten Business Centre Sainsburys 8 - 26 West End Road, Bitterne, SO18 6TG HAR002 Angel Car Park HAR004 Bitterne Leisure Centre, Dean Road, SO18 6AQ Bitterne Library, Bitterne Road East, SQ18 5FG HAR006 491-497 Bitteme Road Fast, SO18 5FQ HAR007 Hare and Hound Pub, Cheriton Avenue, SO18 5JE MILOOT Atlantic Works Off Oakley Road, 5O16 4LL Land opp 1-11 Shirley Park Road (omitting 8 MIL002 Romsey Road) PEA001 Mazda, Bursledon Road, SO19 7LW PEA002 Land at 45 Bryanston Road (to the rear of Gainsford Road and Ashburnham Close) PEA003 30-32 Peartree Avenue, SO19 7JP 44 Woodhouse Road and 179 Spring Road Spring Road, Electrical Works, 362a Spring Road

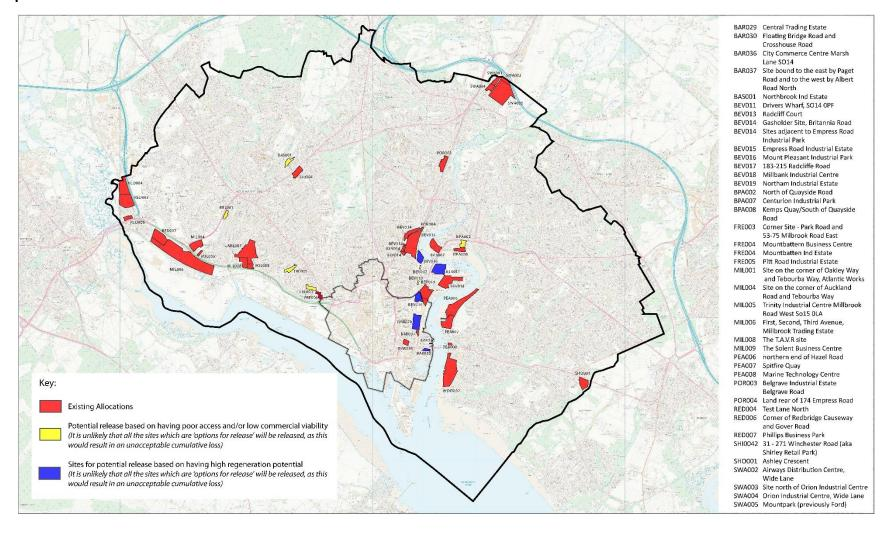
POR001 The Brook, 466 Portswood Road, SO17 3SD POR002 248-252 Priory Road, SO17 2JW RED001 Old Redbridge Road/Surety House, SO15 0NE

RED001 Old Redbridge Road/Surety House, SO15 0NI SHI001 Land r/o 60-74 Jessamine Road and Warren Avenue SO16 6AL

SHI002 29 Winchester Road and Grange Road SHI003 Lidl, 355 Shirley Road, SO15 3JD

SWA001 Land to the rear of Greenacre Court, Greenlea Crescent, Swaythling, 5016 2PG

Map 9



Employment Sites

This hap a repression on contained survey material with map permission of unitarity and earlier of the container of that disjuty's batterial Office of Cover Copyright. Unavarious disproduction infringes Crown Copyright and may lead to prosecution or civil proceedings. Southampton City Council 1000 19679 2022

Scale: NTS | Date: Sept 2022

